

UNIVERSITY OF CAMBRIDGE INTERNATIONAL EXAMINATIONS General Certificate of Education Advanced Subsidiary Level and Advanced Level

GEOGRAPHY

Paper 1 Core Geography INSERT

9696/11 May/June 2013

3 hours

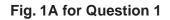
READ THESE INSTRUCTIONS FIRST

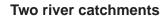
This Insert contains all the Figures and the Table referred to in the questions.

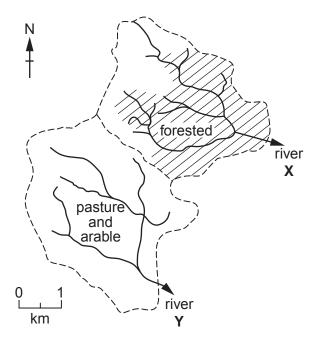
Question 5 Fig. 5a Content removed due to copyright restrictions.

This document consists of 8 printed pages.



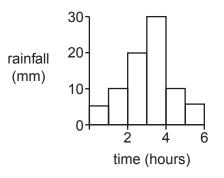




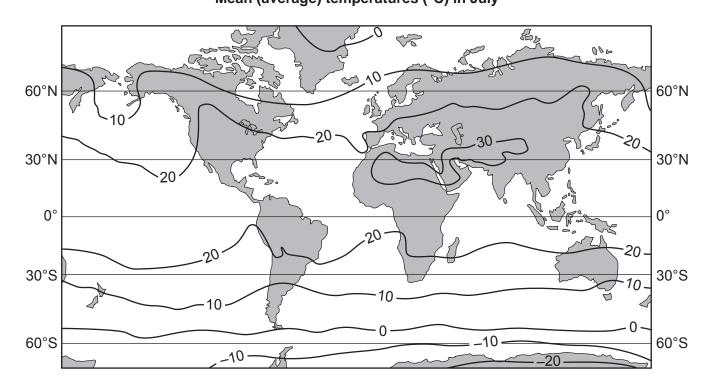


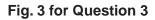


Rainfall event

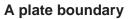


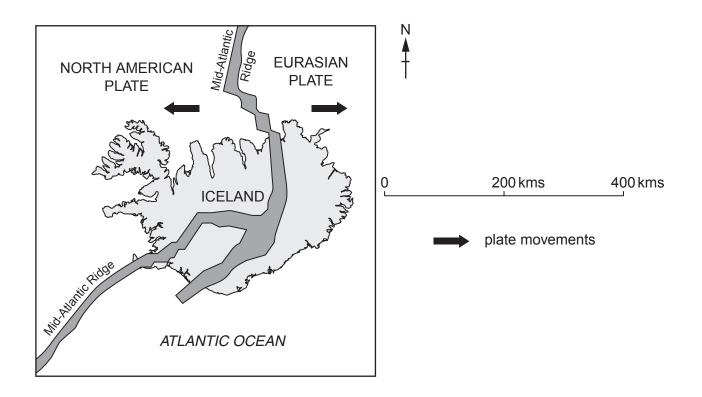


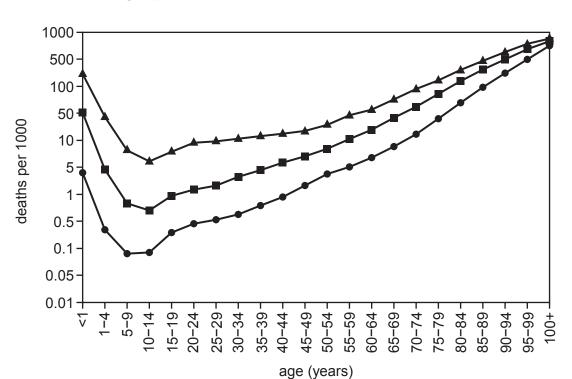


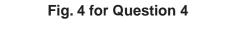


4





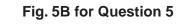




Age-specific death rates for three countries, 2004

Key

- Afghanistan (LEDC)
- ----- Guatemala (LEDC)
- Japan (MEDC)





The countries of North and South America

Table 1 for Question 6

City development index (CDI), 2008

Cities in	CDI	City housing	City infrastructure	City waste	City health	City education
Latin America and the Caribbean	66.3	62.9	70.4	39.5	82.7	75.7
Africa	42.9	49.7	36.2	26.0	50.4	52.0
Asia-Pacific	65.4	62.9	67.8	44.4	78.3	73.4
MEDCs	96.2	90.6	99.2	100.0	94.3	97.1

CDI is the UN Settlement Prog ram's indicator of the de velopment of cities. It is an a verage of the scores for the five components shown. A score of 100 indicates that a city is highly developed.

Permission to reproduce items where third-par ty owned material protected by copyright is included has been sought and cleared w here possible. Every reasonable effort has been made by the publisher (UCLES) to trace copyright holders, but if any items requiring clearance have unwittingly been included, the publisher will be pleased to make amends at the earliest possible opportunity.

University of Cambridge International Examinations is part of the Cambridge Assessment Group. Cambridge Assessment is the br and name of University of Cambridge Local Examinations Syndicate (UCLES), which is itself a department of the University of Cambridge.